CE 59700: Digital Photogrammetric Systems

Fall 2020

=CE 59700: Digital Photogrammetric Systems—

Ayman F. Habib =

Contact Information

- Instructor:
 - Ayman F. Habib
 - Office: HAMP 4108 & DLR 204D
 - Tel: (765) 496-0173
 - E-mail: <u>ahabib@purdue.edu</u>
 - Lectures (HAMP 1266):
 - Monday (3:30 p.m. 6:20 a.m.)
 - Office Hours:
 - Monday & Wednesday(8:30 a.m. 10:30 a.m.)
- Course webpage:
 - <u>http://purdue.edu/CE/DPRG</u>

Course Objectives

- Gain familiarity with the basic principles of photogrammetric operations
- Emphasis:
 - Definition and possible applications,
 - Electromagnetic radiation,
 - Optical principles, film development, and digital cameras,
 - Vertical photography,
 - Image coordinate measurement and reduction,
 - Mathematical and geometric principles,
 - Theory and procedures of photogrammetric orientation,
 - Photogrammetric geo-referencing,
 - Digital image matching, and
 - Digital orthophoto generation.

Course Notes and Textbooks

- Material presented in class, as well as supplemental notes, will be available through the course webpage.
 - Contains all the required material for the assignments and exams.
- Supplementary References (<u>optional</u>):
 - Mikhail, E., Bethel, J., McGlone, J., 2001. Introduction to Modern Photogrammetry. John Wiley & Sons, Inc.
 - McGlone, C, Mikhail, E., Bethel, J., 2012, Manual of Photogrammetry, Sixth Edition, American Society for Photogrammetry and Remote Sensing.
 - Wolf, P., Dewitt, B., 2000. Elements of Photogrammetry with Applications in GIS. McGraw-Hill.
 - Krauss, K., 1993. Photogrammetry, Volume 1: Fundamentals and Standard Processes. Dummler/Bonn.
 - Krauss, K., 1997. Photogrammetry, Volume 2: Advanced Methods and Applications. Dummler/Bonn.

Grading Scheme

• Assignments:

(25% of Total Grade)

- Assignments will be due within roughly two weeks after they are handed out. Grades for late assignments will be reduced by 10% per day for each day overdue.
- Some assignments will require computer programming (Mat lab, C, or C++) and submissions must include a softcopy of the source code (well documented) and the program output.
- Mid-Term Exam: (25% of Total Grade)
- Final Exam: (50% of Total Grade)
 - Exams are closed book/notes oral exams are an option.
- Bonus points for class participation

Syllabus (Course Content)

- Chapter 1: Introduction
 - Definition, concepts, and applications
- Chapter 2: Electro-Magnetic Radiation
 - Energy sources and radiation principles
- Chapter 3: Basic Optics
 - Principles of geometric optics and important optical conditions for photogrammetric applications
- Chapter 4: Film Development & Digital Cameras
 - Development of B/W and color films
 - Digital cameras (frame and line cameras)
- Chapter 5: Vertical Photography
 - Basic definitions, image scale, image to ground coordinate transformation, relief displacement

=CE 59700: Digital Photogrammetric Systems—

Syllabus (Course Content)

- Chapter 6: Image Coordinate Measurements
 - Measurements and necessary reductions of image coordinates
- Chapter 7: The Mathematical Model
 - Rotation matrices, the collinearity equations (concept and derivation)
 - Projective transformation, DLT, and RFM
- Chapter 8: Theory of Orientation
 - Interior, relative, and absolute orientation
- Chapter 9: Photogrammetric Bundle Adjustment
 - Sequential reconstruction of the normal equation matrix and derivation of the unknown parameters
- Chapter 10: Photogrammetric Geo-Referencing
 - Integrated sensor orientation and direct geo-referencing


Syllabus (Course Content)

- Chapter 11: Digital Image Matching
 - Identification of conjugate points in overlapping images (cross correlation and least-squares matching)
- Chapter 12: Digital Orthophoto Generation
 - Polynomial rectification, differential rectification, and true orthophotos

Ch 1: Introduction

- Definition & Objectives
- Applications:
 - Reconnaissance
 - Production of Topographic Maps
 - DEM Generation
 - Close Range Photogrammetry:
 - Precision survey of buildings and engineering objects
 - Documentation of historical buildings
 - Medical applications
 - Mapping of roads and nearby objects (mobile mapping systems)

Ch 1: Introduction

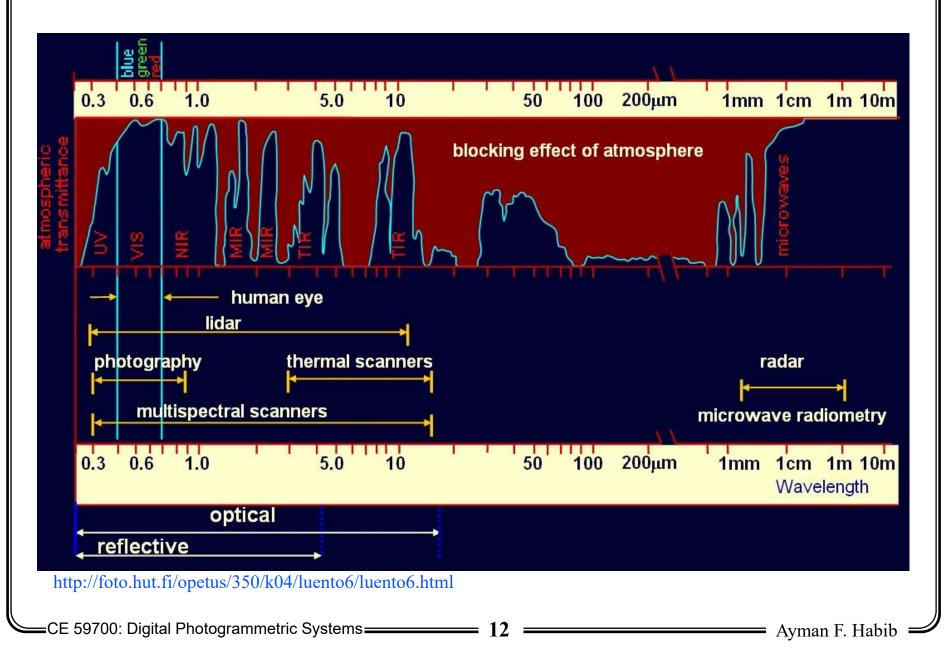


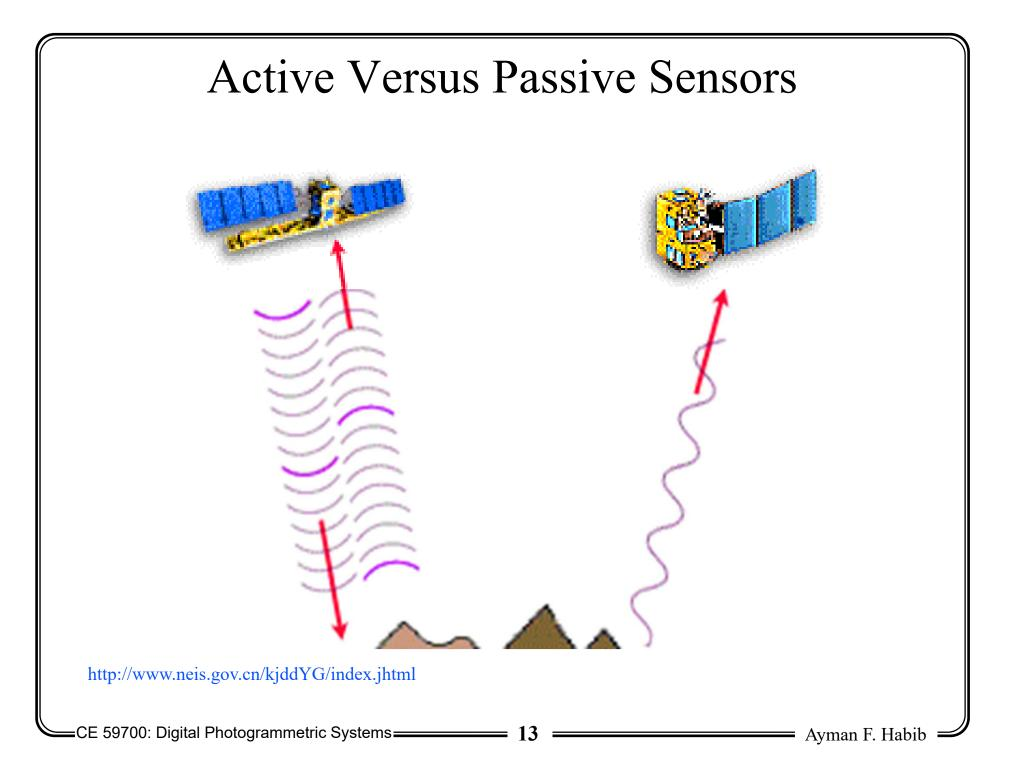
Art and science of tool development for automatic generation of spatial and descriptive information from multi-sensory data and/or systems

Ch 2: Electro-Magnetic Radiation

- Bands of the electro-magnetic radiation:
 - Radio waves
 - Microwaves
 - Infrared radiation
 - Visible light
 - Ultraviolet rays
 - X-rays
 - Gamma rays
- Properties of the electro-magnetic radiation
- Passive versus active remote sensing systems

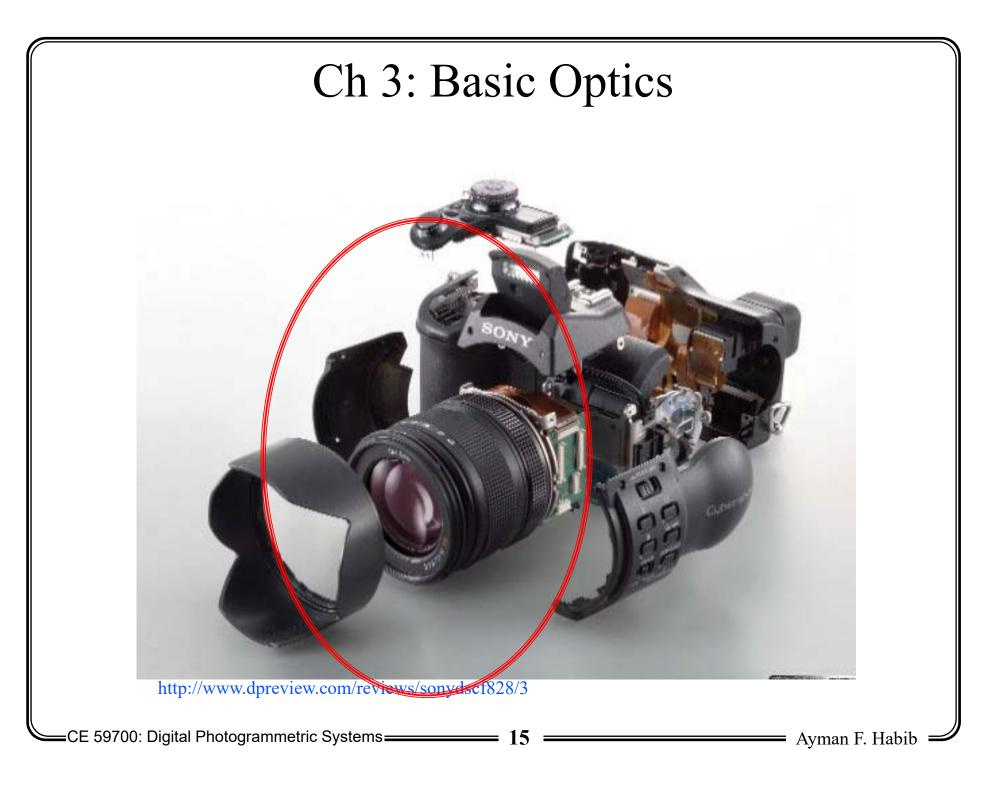
Ch 2: Electro-Magnetic Radiation





Ch 3: Basic Optics

- Basic camera components
- Reflection and refraction
- Lenses: Definitions
- Lens equation, aberrations, and distortions
- Diffraction
- Resolving power of optical systems
 - Depth of focus and depth of field
 - Motion blur



Ch 4: Film Development & Digital Cameras

- Photographic film components
- Processing of Black and White (B/W) film
 - Negative film & inverse film
- Nature of color
- Processing of color film
 - Negative film & inverse film
- Digital cameras
 - Frame cameras
 - Line cameras (push-broom, three-line, and panoramic scanners)



Ch 4: Analog Cameras



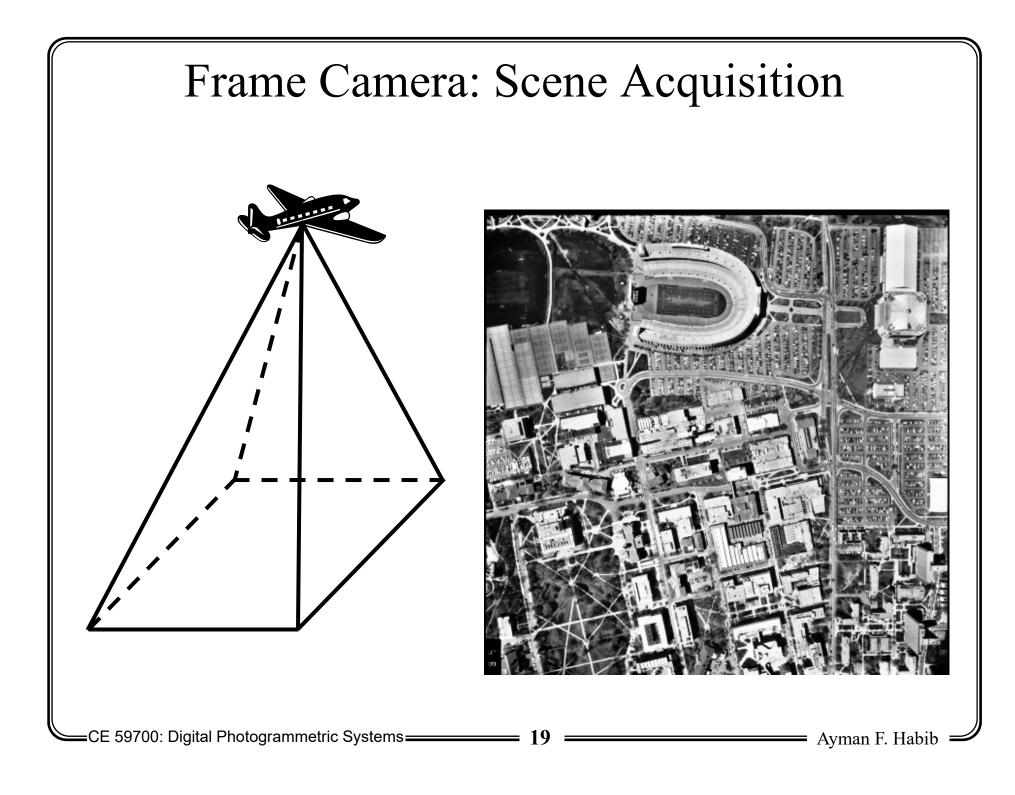


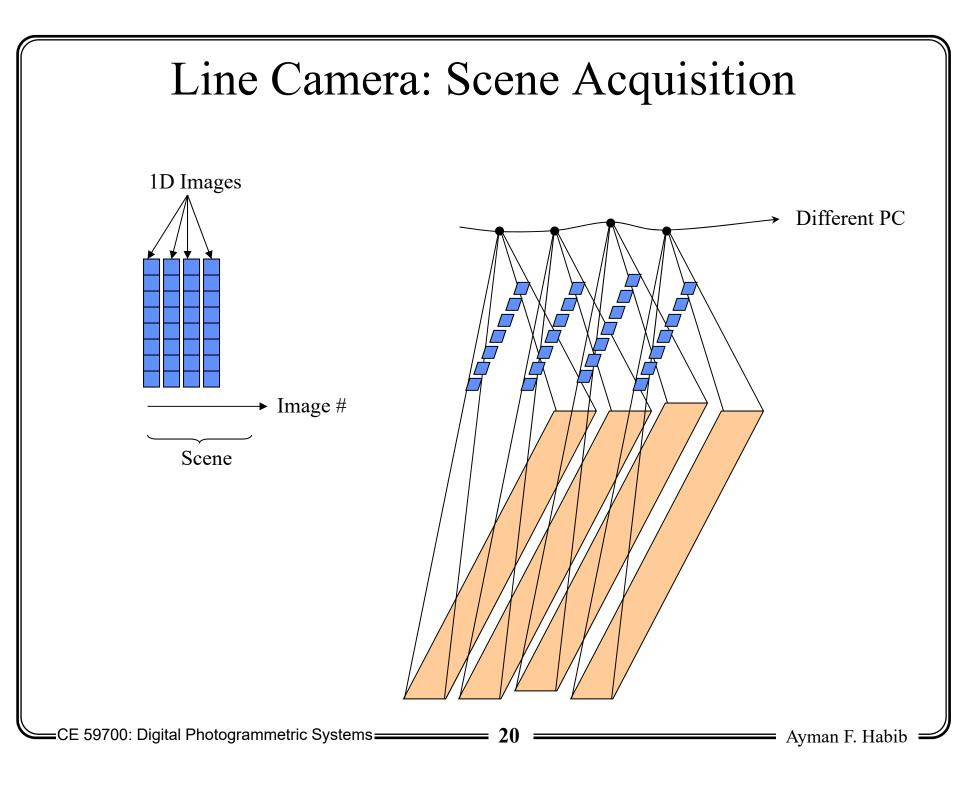
Negative Film

Positive Film

http://www.beautiful-landscape.com/

= Ayman F. Habib =






Ch 5: Vertical Photography

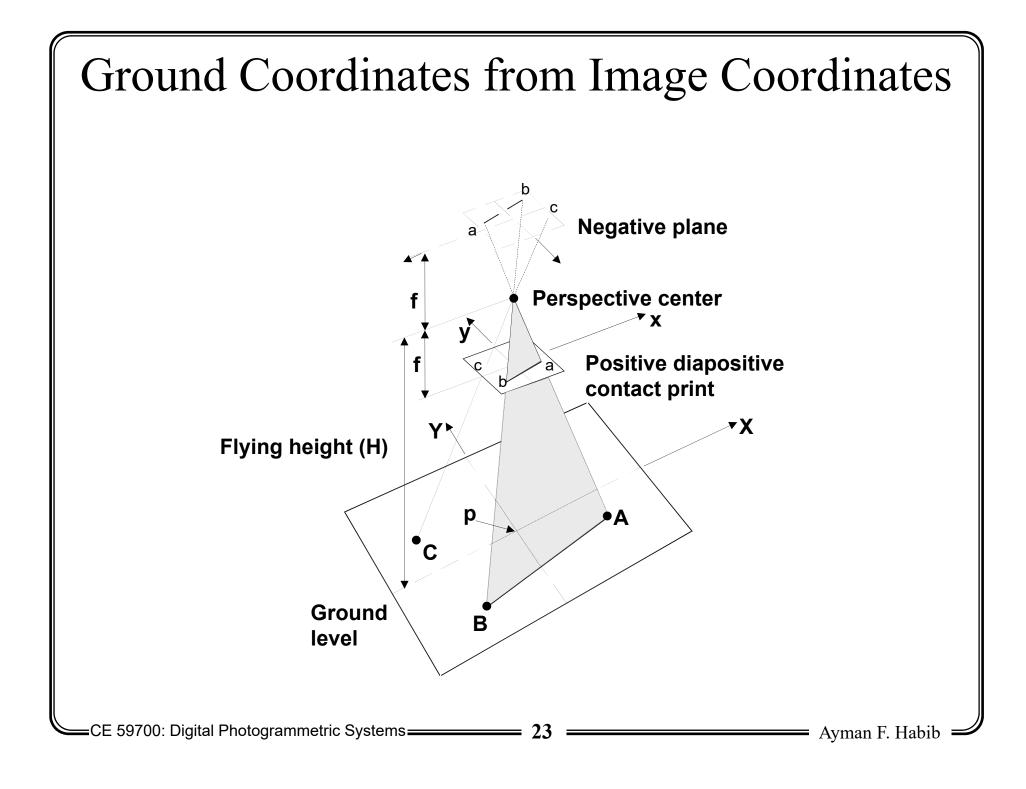
- Image versus map characteristics
- Vertical photography: definitions and characteristics
- Image scale
- Mathematical relationship between corresponding image and ground coordinates
- Relief displacements

Ch 5: Vertical Photography






Oblique photographs



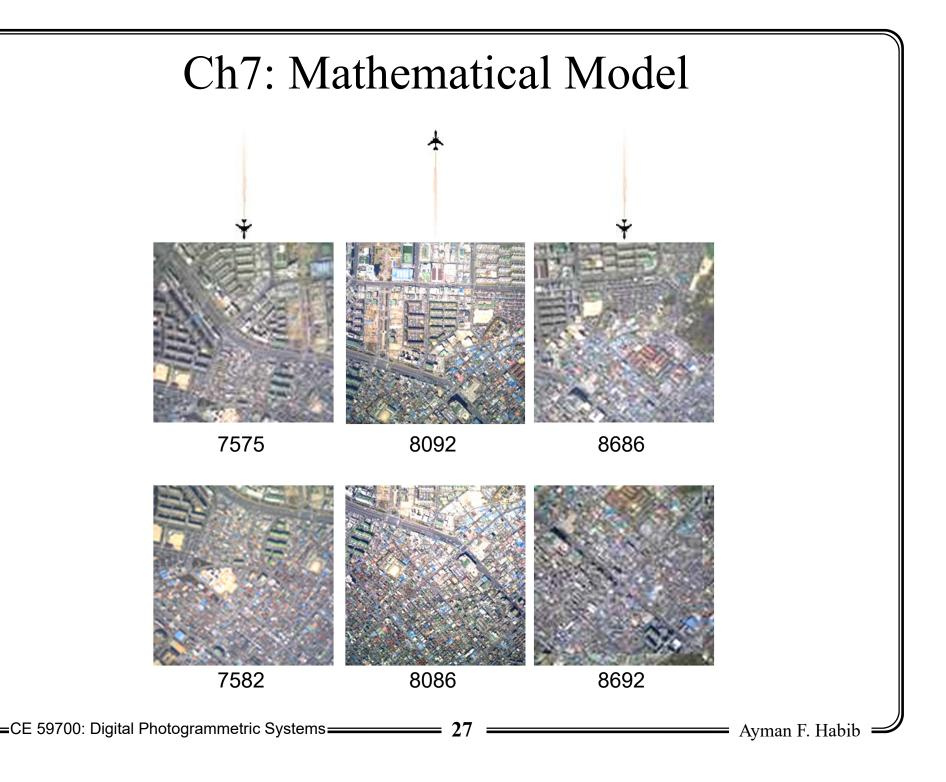
Ch 6: Image Coordinate Measurements

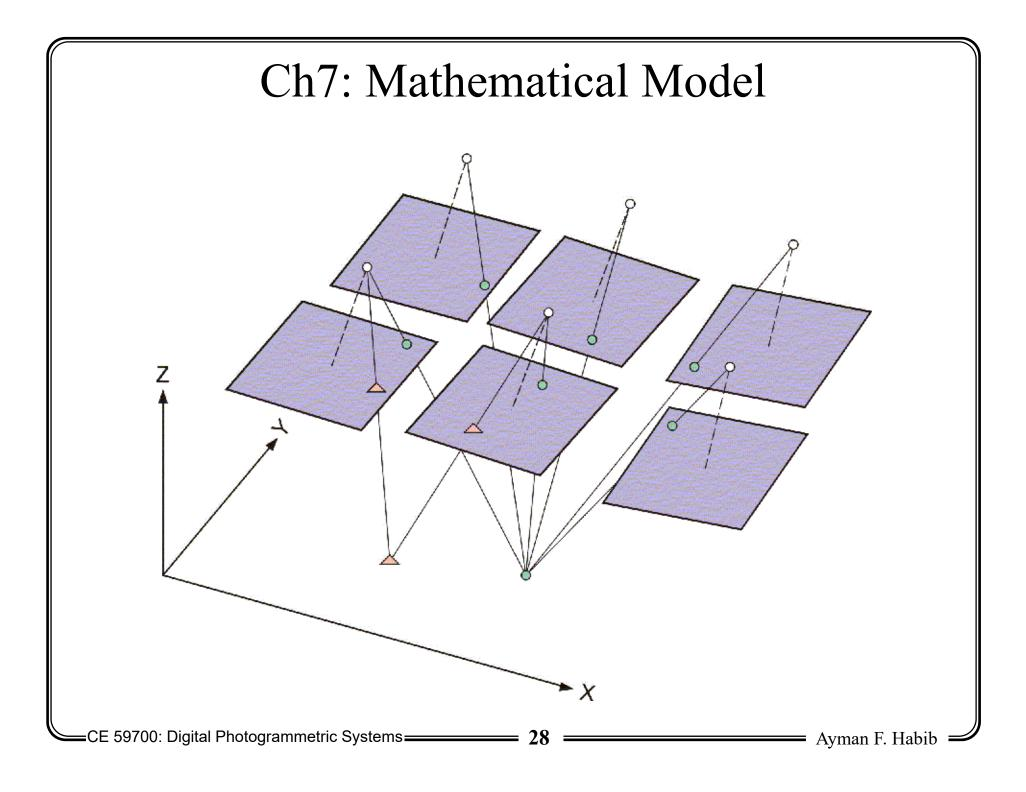
- Image coordinate measurements in analog, analytical, and digital environments
- Comparators: mono and stereo-comparators
- Comparator to image coordinate transformations
- Reduction/refinement of image coordinate measurements:
 - Radial and de-centering lens distortions
 - Atmospheric refraction
 - Earth curvature



Ch7: Mathematical Model

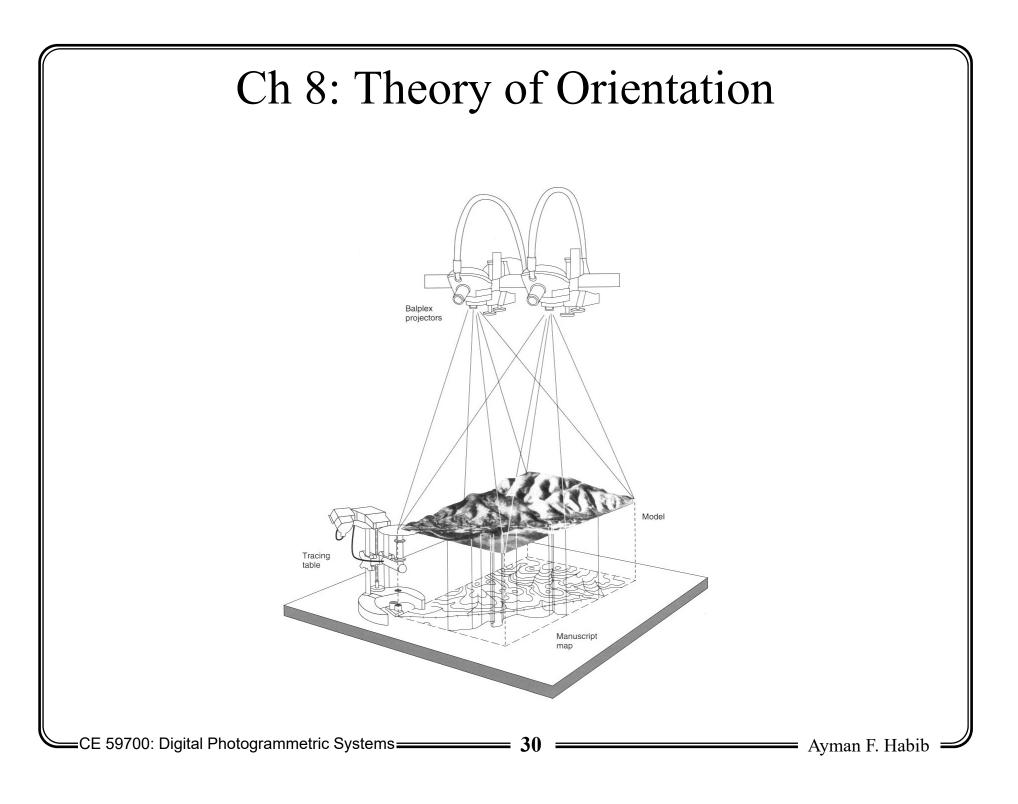
- Objectives: Derive the general mathematical relationship between corresponding image and object space coordinates
- Projection alternatives
- Rotation matrices (2-D and 3-D)
 - Derivations and characteristics
- Collinearity equations
 - Concept and derivation
- Projective transformation, DLT, and RFM
- Least-squares adjustment in photogrammetry





Ch 8: Theory of Orientation

- Objective: Transform centrally projected images into a three-dimensional model which we can use to plot an orthogonal map
- Interior orientation
- Exterior orientation:
 - Relative orientation
 - X versus y-parallax
 - Absolute orientation
- Aerial Triangulation: Strip and block triangulation



Ch 9: Bundle Block Adjustment

- Objective: Mathematical manipulation of the observation equations to speed up the
 - Formation of the normal equation matrix, and
 - Derivation of the unknown parameters
- Special cases:
 - Single photo resection,
 - Spatial intersection,
 - Relative orientation, and
 - Stereo-pair orientation

Ch 9: Bundle Block Adjustment

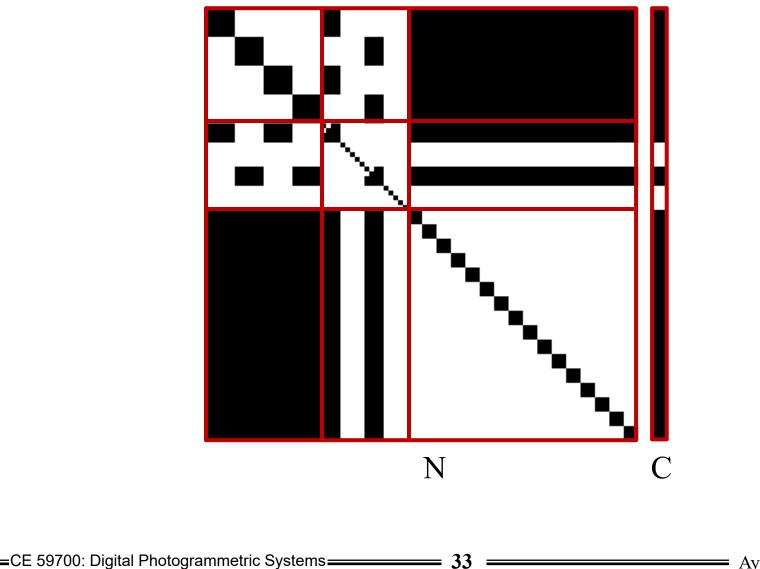


- All the points appear in all the images.
- Two images were captured by each camera.

• 2 cameras


- 4 images
- 16 points •

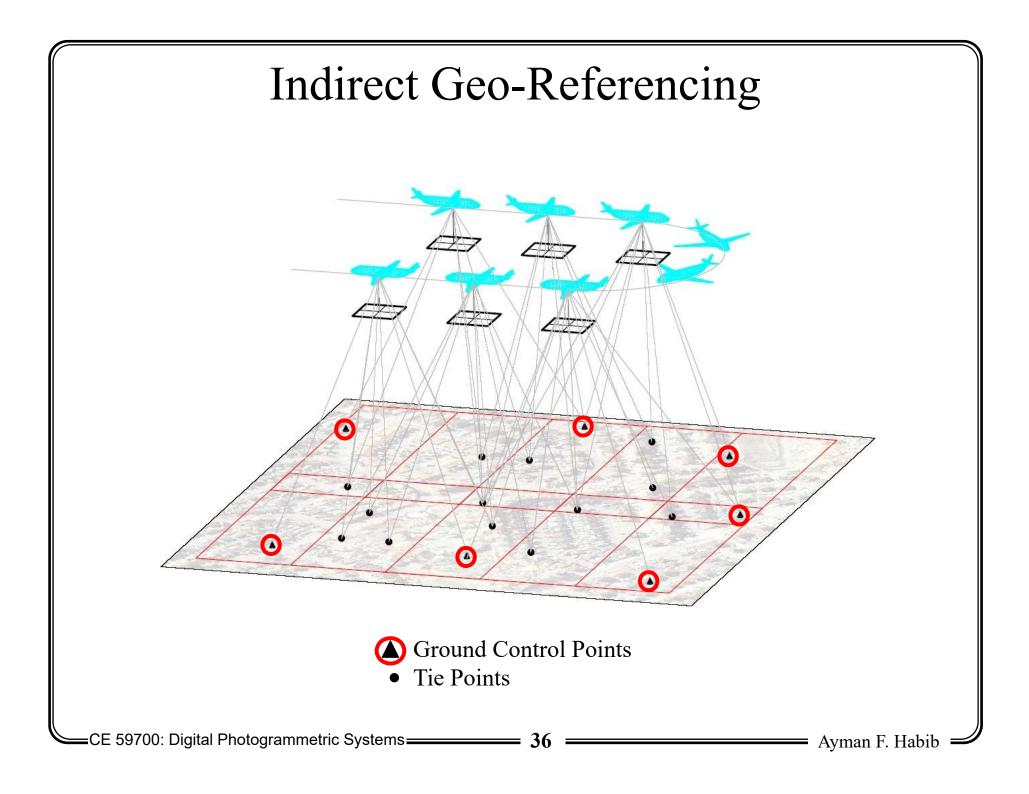
Ch 9: Bundle Block Adjustment



Ch 10: Photogrammetric Geo-Referencing

- Objective: Define the position and orientation of the different images at the moment of exposure
 - Exterior Orientation Parameters (EOP)
- Geo-referencing alternatives:
 - Indirect geo-referencing,
 - Integrated Sensor Orientation (ISO), and
 - Direct geo-referencing





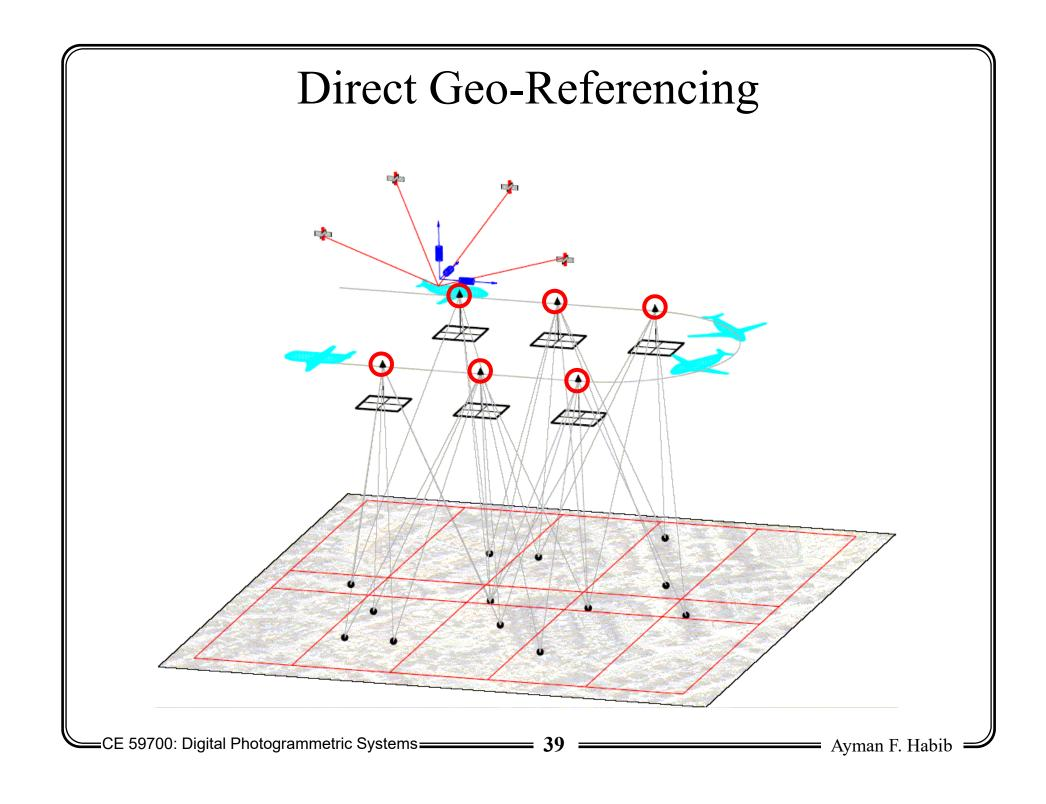
Indirect Geo-Referencing

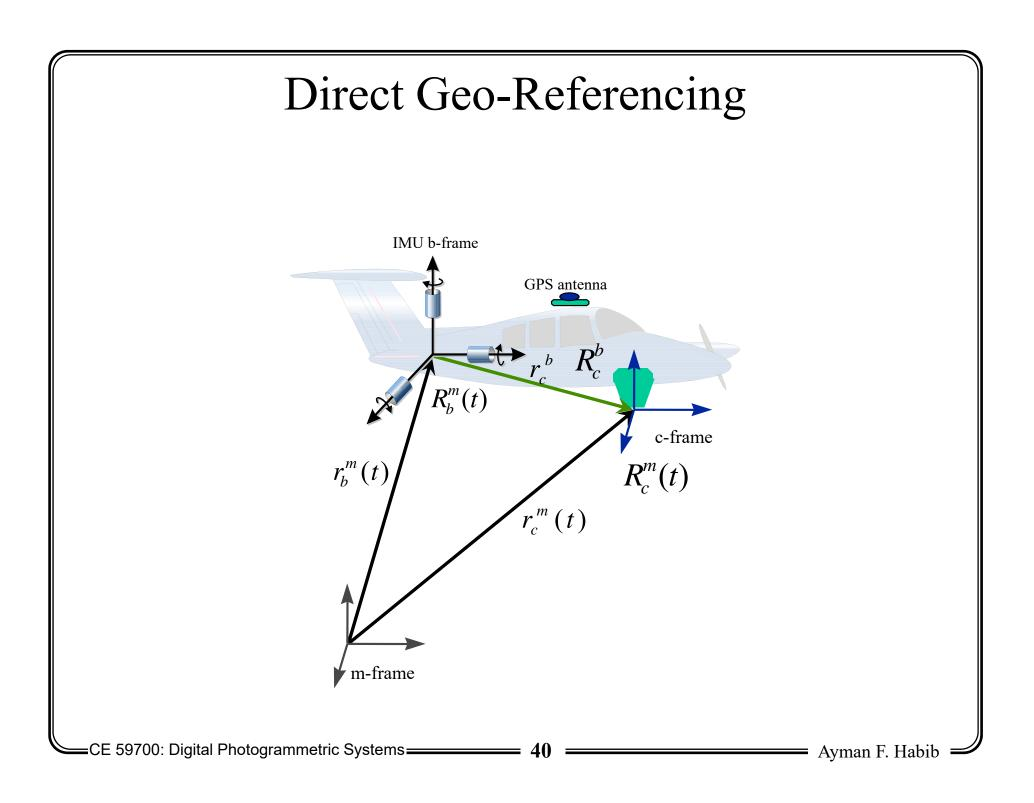


Indirect Geo-Referencing




Natural Targets





Direct Geo-Referencing: Airborne System **GPS** Antenna executive Beechcraft INS PC Two Base Stations Camera **GPS Receiver** =CE 59700: Digital Photogrammetric Systems ______ 41 ——— Ayman F. Habib =

Direct Geo-Referencing: Land-Based System



Direct Geo-Referencing: Land-Based System



Ch 11: Digital Image Matching

- Objective: Automated identification of conjugate points in overlapping images
- Terminology
- Issues affecting the complexity of the matching problem
- Area-based matching:
 - Cross correlation, and
 - Least-squares matching
- Image resampling according to epipolar geometry




Image Matching






Image Matching




Original Images

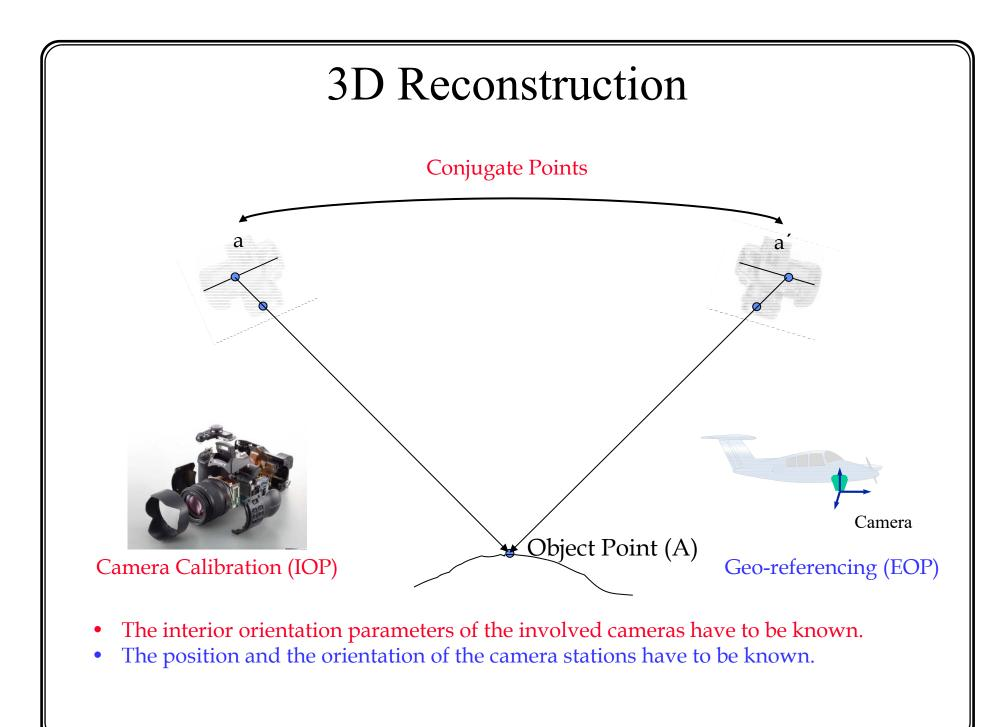
• Conjugate points do not have the same y-coordinates.



Normalized Images

• Conjugate points have the same y-coordinates.







=CE 59700: Digital Photogrammetric Systems — 50 =

🗕 Ayman F. Habib 🤫

Ch 12: Digital Orthophoto Generation

- Objective: Manipulate a perspective image to remove the sensor tilt and terrain relief effects
- Image resampling: Interpolation of intensity values
- Image transformation: Direct and indirect transformation
- Image Rectification:
 - Polynomial rectification,
 - Differential rectification, and
 - True orthophoto generation





CE 59700: Roadmap

- Chapter 1: Introduction
- Chapters 2-4: Data acquisition
- Chapters 5 12: Data manipulation
 - Chapter 5: Vertical imagery
 - Chapter 6: Image coordinate measurements and refinements
 - Chapters 7 10: Mathematical model, bundle block adjustment, integrated sensor orientation, and direct georeferencing
 - Chapter 11: Digital image matching
 - Chapter 12: Production of map-like images (orthophotos)